

Disabled Bay associate with 58 Ardenslate Road, Dunoon



Development and Infrastructure Services Director: Kirsty Flanagan

 Drawing Number:
 BCDB2021/01

 Drn By SCa
 Scale: NTS

 Chk by SW
 Date: 14/04/2021





Disabled Bay associate with 8 Argyll Terrace, Kirn, Dunoon



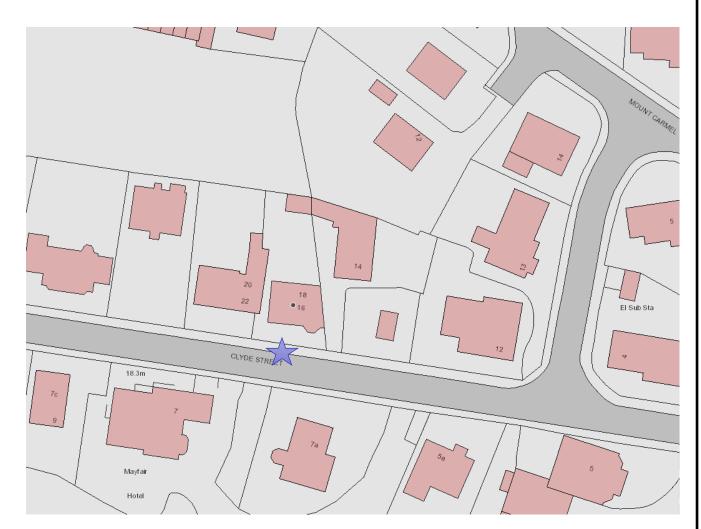
Development and Infrastructure Services Director: Kirsty Flanagan

 Drawing Number:
 BCDB2021/02

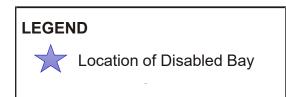
 Drn By SCa
 Scale: NTS

 Chk by SW
 Date: 14/04/2021





Disabled Bay associate with 16 Clyde Street, Kirn Dunoon



Development and Infrastructure Services Director: Kirsty Flanagan

 Drawing Number:
 BCDB2021/03

 Drn By SCa
 Scale: NTS

 Chk by SW
 Date: 14/04/2021





Disabled Bay associate with 5 Kirk Street, Dunoon



Development and Infrastructure Services Director: Kirsty Flanagan

 Drawing Number:
 BCDB2021/04

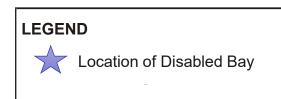
 Drn By SCa
 Scale: NTS

 Chk by SW
 Date: 14/04/2021





Disabled Bay associate with 1 "Broughallen Gardens" (on Marine Parade, Kirn, Dunoon



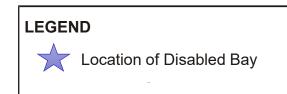
Development and Infrastructure Services Director: Kirsty Flanagan

Drawing Number: BCDB2021/05	
Drn By _{SCa}	Scale: NTS
Chk by SW	Date: 14/04/2021





Disabled Bay associate with 5 Miller Avenue, Innellan



Development and Infrastructure Services Director: Kirsty Flanagan

 Drawing Number:
 BCDB2021/06

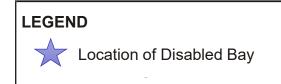
 Drn By SCa
 Scale: NTS

 Chk by SW
 Date: 14/04/2021





Disabled Bay associate with "2 Mentone Place" at 59 Shore Road, Innellan



This is the Location Plan of Residential Disabled Bays refer to in the "Argyll and Bute Council (Disabled Street Parking – Bute & Cowal) (variation) (no.3) Order 2022" Development and Infrastructure Services Director: Kirsty Flanagan

 Drawing Number
 BCDB2021/07

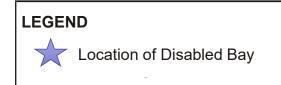
 Drn By SCa
 Scale: NTS

 Chk by SW
 Date: 14/04/2021





Disabled Bay associate with Ivy Cottage on Shore Road, near Strone Post Office, Dunoon



Development and Infrastructure Services Director: Kirsty Flanagan

 Drawing Number
 BCDB2021/08

 Drn By SCa
 Scale: NTS

 Chk by SW
 Date: 14/04/2021





Disabled Bay associate with 43 Victoria Road, Dunoon



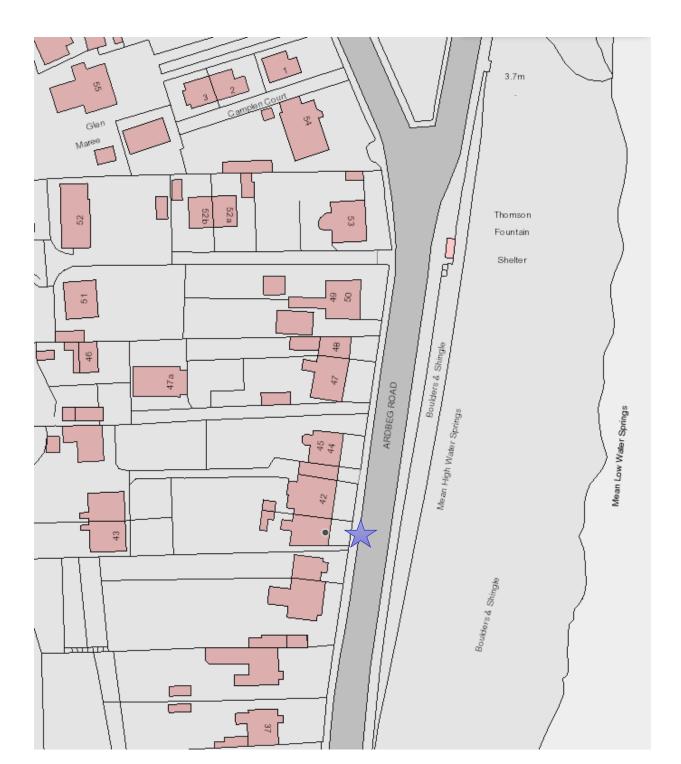
Development and Infrastructure Services Director: Kirsty Flanagan

 Drawing Number:
 BCDB2021/09

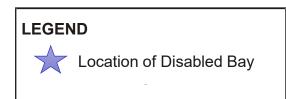
 Drm By SCa
 Scale: NTS

 Chk by SW
 Date: 14/04/2021





Disabled Bay associate with Ground Floor Flat, 41 Ardbeg Road, Rothesay



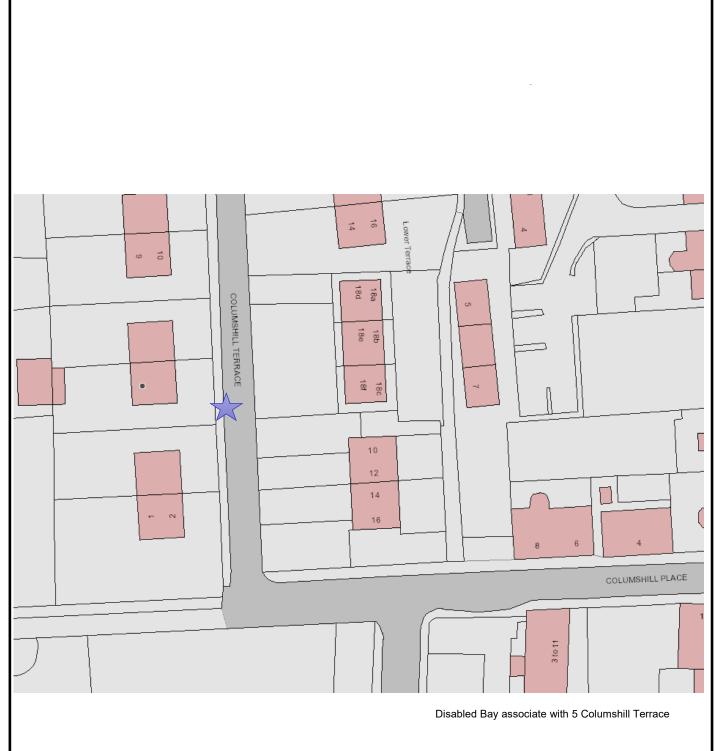
Development and Infrastructure Services Director: Kirsty Flanagan

 Drawing Number
 BCDB2021/10

 Drn By SCa
 Scale: NTS

 Chk by SW
 Date: 14/04/2021









Location of Disabled Bay

This is the Location Plan of Residential Disabled Bays refer to in the "Argyll and Bute Council (Disabled Street Parking – Bute & Cowal) (variation) (no.3) Order 2022"


Development and Infrastructure Services Director: Kirsty Flanagan

Drawing Number: BCDB2021/11 Drn By SCa Chk by SW 14/04/2021





Disabled Bay associate with 12 Mount Stuart Road Rothesay



Development and Infrastructure Services Director: Kirsty Flanagan

 Drawing Number:
 BCDB2021/12

 Drn By SCa
 Scale: NTS

 Chk by SW
 Date: 14/04/2021

