

(variation) (no.3) Order 2022"

Drn By SCa Scale: NTS Chk by SW 14/04/2021





Disabled Bay associate with 3 Adelaide Street, Helensburgh G84 7AF

This is the Location Plan of Residential Disabled Bays refer to in the "Argyll and Bute Council (Disabled Street Parking – Helensburgh & Lomond) (variation) (no.3) Order 2022"

Title:

Development and Infrastructure Servic Director: Kirsty Flanagan Drawing Number: HLDB2021/02

Scale: NTS

14/04/2021

Location of Disabled Bay

LEGEND

Drn By SCa

Chk by SW

ces	Argy
	B it
	COUNCI



Disabled Bay associate with 24 & 26 Ardencaple Quadrant, Helensburgh

LEGEND

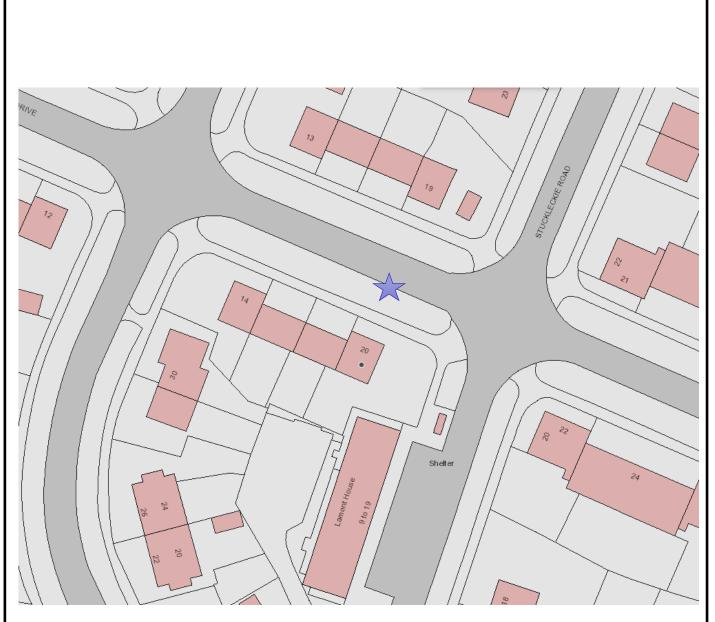
Location of Disabled Bay

This is the Location Plan of Residential Disabled Bays refer to in the "Argyll and Bute Council (Disabled Street Parking – Helensburgh & Lomond) (variation) (no.3) Order 2022"

Title:

Development and Infrastructure Services Director: Kirsty Flanagan Drawing Number: HLDB2021/03 Drn By SCa Scale: NTS Chk by SW Date: 14/04/2021





Disabled Bay associate with 20 Ben Bouie Drive, Helensburgh G84 7ND

LEGEND

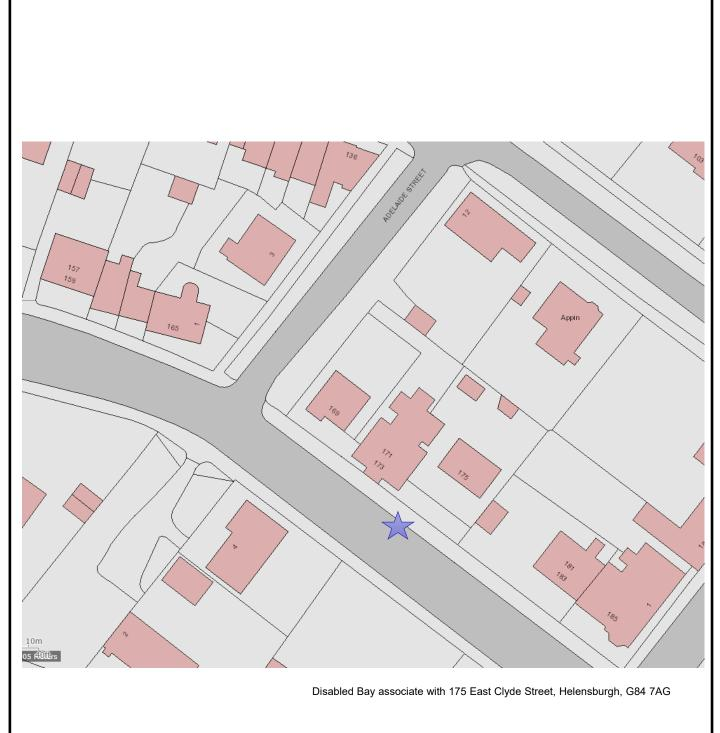
This is the Location Plan of Residential Disabled Bays refer to in the "Argyll and Bute Council (Disabled Street Parking – Helensburgh & Lomond) (variation) (no.3) Order 2022"

Title:

Development and Infrastructure Services Director: Kirsty Flanagan Drawing Number: HLDB2021/04 Drm By SCa Scale: NTS Chk by SW Date: 14/04/2021

Location of Disabled Bay





LEGEND

Location of Disabled Bay

This is the Location Plan of Residential Disabled Bays refer to in the "Argyll and Bute Council (Disabled Street Parking – Helensburgh & Lomond) (variation) (no.3) Order 2022"

Title

Development and Infrastructure Services Director: Kirsty Flanagan		
Drawing Number: HLDB2021/05		
Drn By SCa	Scale: NTS	
Chk by SW	Date: 14/04/2021	





Disabled Bay associate with 84C East Princes Street, Helensburgh, G84 7DF



Location of Disabled Bay

This is the Location Plan of Residential Disabled Bays refer to in the "Argyll and Bute Council (Disabled Street Parking – Helensburgh & Lomond) (variation) (no.3) Order 2022"

Title

Development and Infrastructure Services Director: Kirsty Flanagan Drawing Number: HLDB2021/06 Drn By SCa Scale: NTS Chk by SW Date: 14/04/2021





Disabled Bay associate with 1/9 Hood Court, Helensburgh

LEGEND

Location of Disabled Bay

This is the Location Plan of Residential Disabled Bays refer to in the "Argyll and Bute Council (Disabled Street Parking – Helensburgh & Lomond) (variation) (no.3) Order 2022"

Title:

Development and Infrastructure Services Director: Kirsty Flanagan Drawing Number: HLDB2021/07 Drn By SCa Scale: NTS Chk by SW Date: 14/04/2021





Disabled Bay associate with 42 Johnson Court Helensburgh, G84 7LJ

This is the Location Plan of Residential Disabled Bays refer to in the "Argyll and Bute Council (Disabled Street Parking – Helensburgh & Lomond) (variation) (no.3) Order 2022"

Title:

LEGEND

Location of Disabled Bay

Development and Infrastructure Services Director: Kirsty Flanagan Drawing Number: HLDB2021/08 Drn By SCa Scale: NTS Chk by SW Date: 14/04/2021





Disabled Bay associate with 22b West King Street Helensburgh G84 8EB

LEGEND

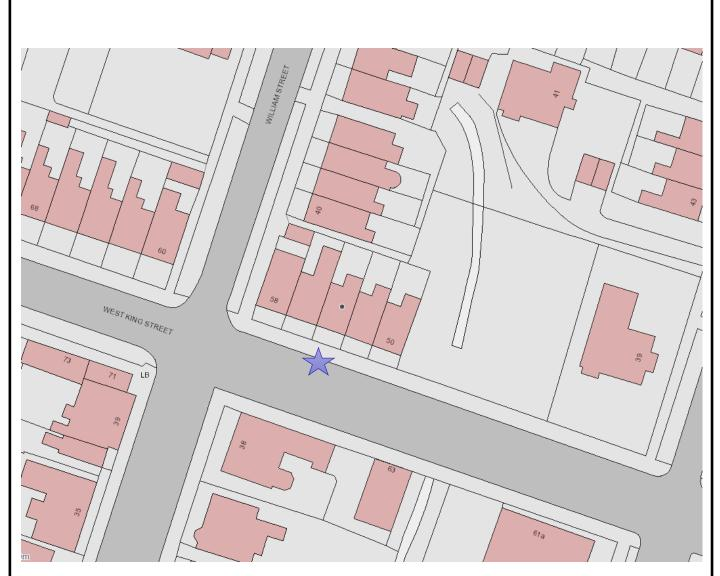
This is the Location Plan of Residential Disabled Bays refer to in the "Argyll and Bute Council (Disabled Street Parking – Helensburgh & Lomond) (variation) (no.3) Order 2022"

Title:

Development and Infrastructure Services Director: Kirsty Flanagan Drawing Number: HLDB2021/09 Drn By _{SCa} Scale: _{NTS} Chk by _{SW} Date: 14/04/2021

Location of Disabled Bay





Disabled Bay associate with 54 West King Street, Helensburgh

LEGEND

This is the Location Plan of Residential Disabled Bays refer to in the "Argyll and Bute Council (Disabled Street Parking – Helensburgh & Lomond) (variation) (no.3) Order 2022"

Title:

Development and Infrastructure Services Director: Kirsty Flanagan Drawing Number: HLDB2021/10 Drn By _{SCa} Scale: _{NTS} Chk by _{SW} Date: 14/04/2021

Location of Disabled Bay





Disabled Bay associate with outside Library Helensburgh, at 59 West King Street, Helensburgh G84 8EB

LEGEND

Location of Disabled Bay

This is the Location Plan of Residential Disabled Bays refer to in the "Argyll and Bute Council (Disabled Street Parking – Helensburgh & Lomond) (variation) (no.3) Order 2022"

Title

Development and Infrastructure Services Director: Kirsty Flanagan Drawing Number: HLDB2021/11 Drn By SCa Scale: NTS Chk by SW

14/04/2021





Disabled Bay associate with 19 Rowmore Quay Pier Road Rhu G84 8TA

LEGEND

Location of Disabled Bay

This is the Location Plan of Residential Disabled Bays refer to in the "Argyll and Bute Council (Disabled Street Parking – Helensburgh & Lomond) (variation) (no.3) Order 2022"

Title:

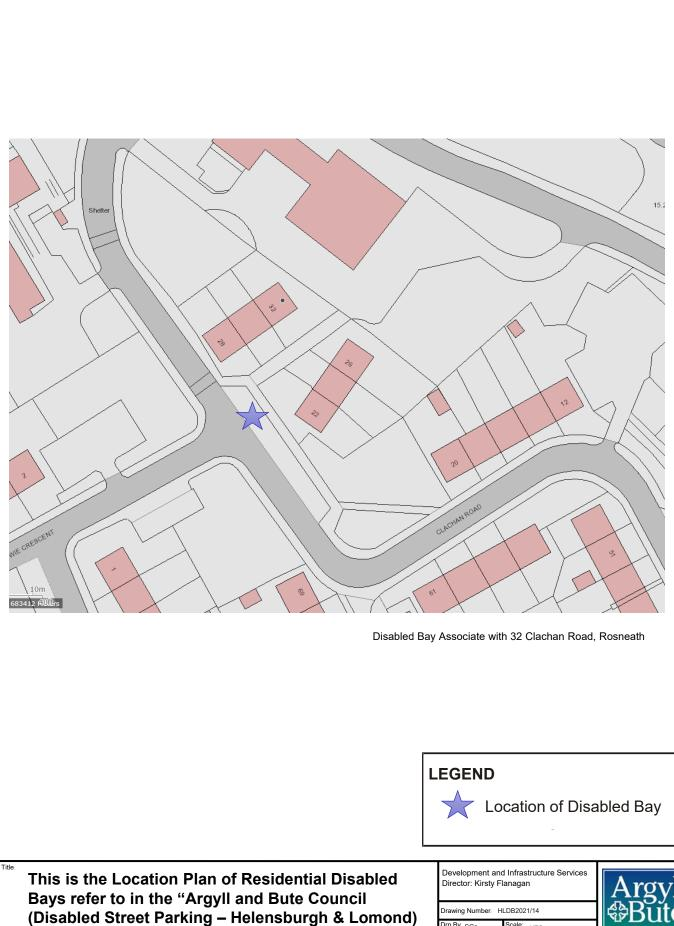
Development and Infrastructure Services Director: Kirsty Flanagan Drawing Number: HLDB2021/12 Drn By SCa Scale: NTS Chk by SW 14/04/2021





(Disabled Street Parking – Helensburgh & Lomond) (variation) (no.3) Order 2022" Drawing Number: HLDB2021/13 Drn By _{SCa} Scale: _{NTS} Chk by _{SW} Date: 14/04/2021





(variation) (no.3) Order 2022"

Drn By SCa Scale: NTS Chk by SW 14/04/2021





Disabled Bay associate with 15 Glenloin Crescent Succoth G83 7AN

This is the Location Plan of Residential Disabled Bays refer to in the "Argyll and Bute Council (Disabled Street Parking – Helensburgh & Lomond) (variation) (no.3) Order 2022"

Title:

LEGEND

Location of Disabled Bay

Development and Infrastructure Services Director: Kirsty Flanagan Drawing Number: HLDB2021/15 Drn By SCa Scale: NTS Chk by SW Date: 14/04/2021

